Watershed and Native Ecosystem Protection in Hawaii Department of Land and Natural Resources Division of Forestry and Wildlife October 5, 2017 ORMP Coordinated Working Group Meeting Photo: Christian Kahahawai



Department of Land & Natural Resources (DLNR)



Division of Forestry & Wildlife (DOFAW)

Wildlife

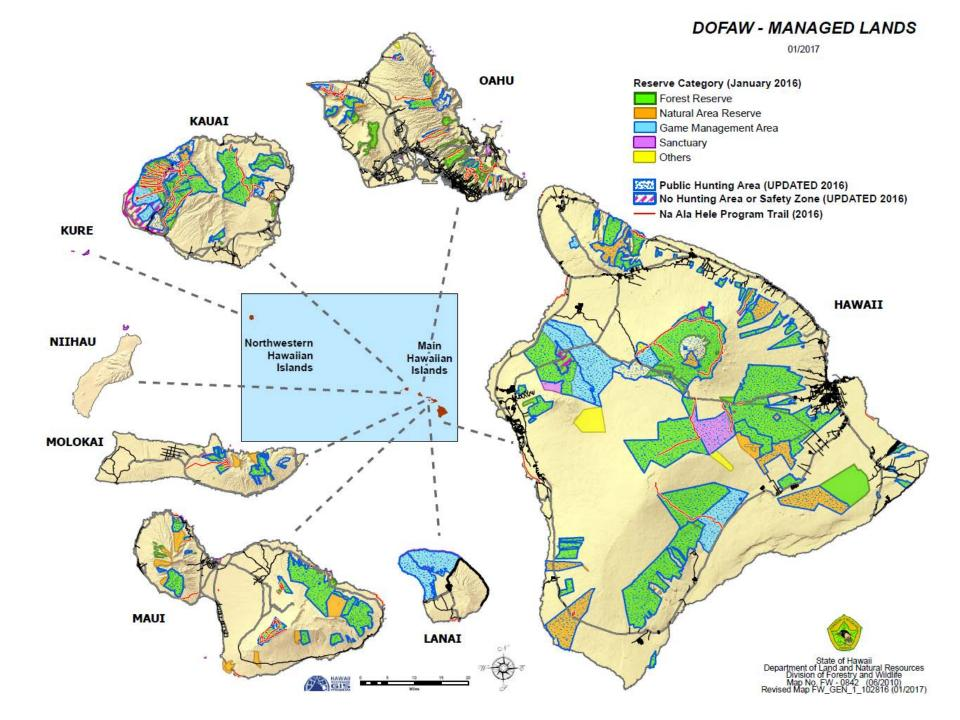
Native Ecosystem Protection & Management

Na Ala Hele

Forestry









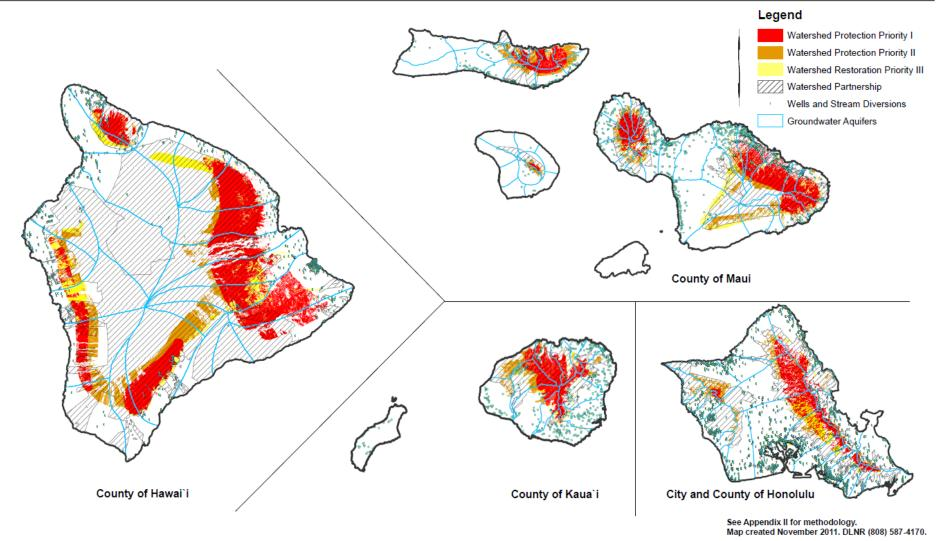








Priority Watershed Areas





Strengthening our waters, land and food for Hawaii's communities

double local food production



100% increase in local agricultural production by 2020

Hawai'i interagency biosecurity plan



Stronger invasive species policy, infrastructure and capacity by 2027 30 x 30 watershed protection



30% of priority watersheds protected by 2030 30 x 30 marine management



30% of nearshore marine areas effectively managed by 2030

100% renewable energy



Complete transfer to clean, renewable energy by 2045

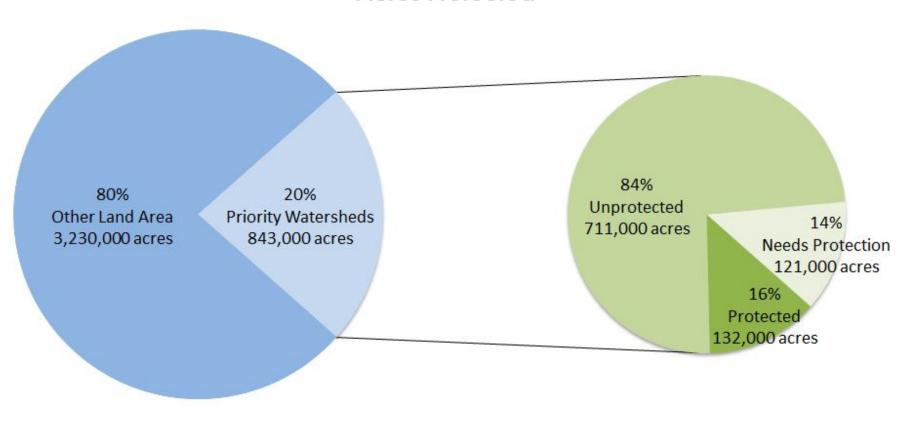


Aloha CHALLENGE

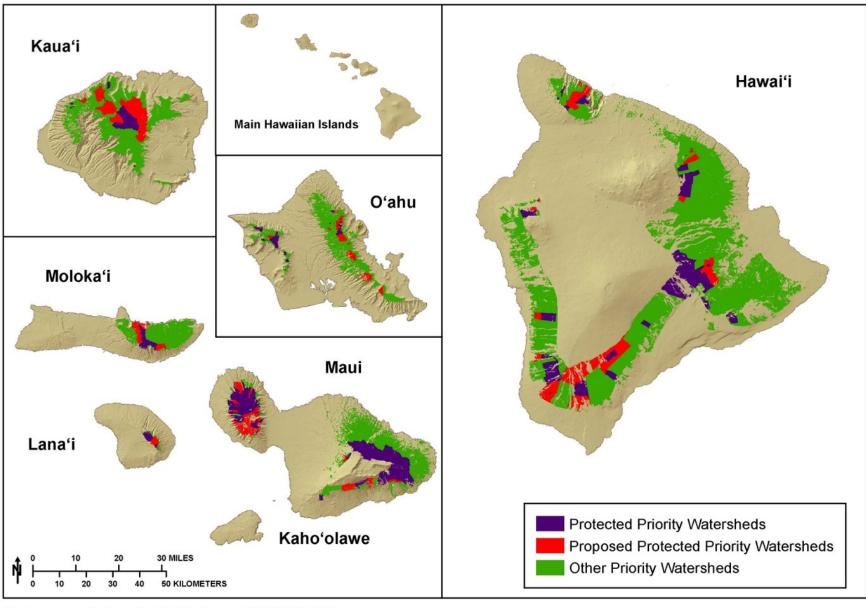




Hawaii's Priority Watersheds Acres Protected

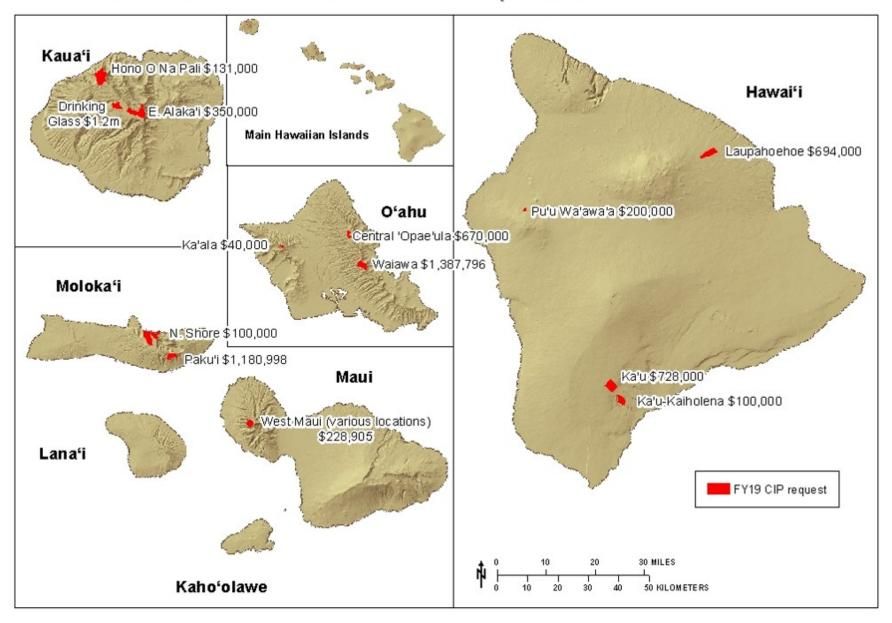


30x30 Watershed Plan



Features approximate and subject to change. DOFAW 587-4170.

FY 19 Watershed CIP Requests - \$7m




Hawai'i Ocean Resources Management Plan July 2013 Pühättonu Mokumanament

ORMP Management Priority #3 Watershed Management

Connecting Land and Sea

- Address soil erosion and pollutant loads
- Enhance water quality and increase water quantity
- Ungulate removal
- Weed control
- Native forest restoration
- o <u>Protect priority watersheds</u>



The Rain Follows The Forest

Hahai no ka ua i ka ulula`au

A Plan to Replenish Hawaii's Source of Water

Department of Land and Natural Resources - State of Hawai'i

November 20





A Blueprint for Action

Water Security for an Uncertain Future

2016-2018-








Hawai'i Fresh Water Initiative



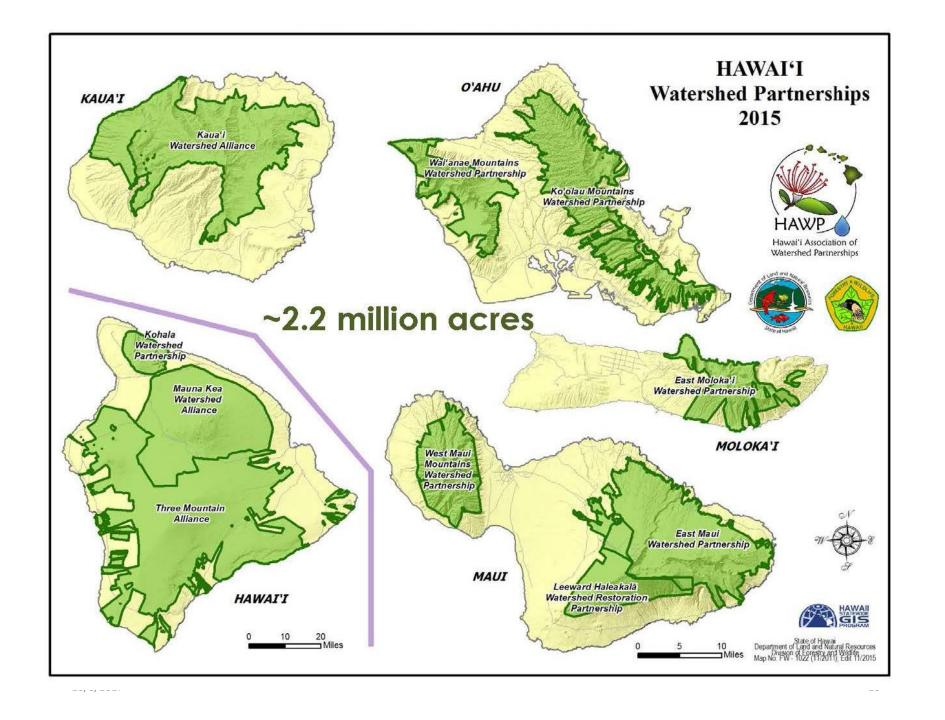
HAWAI'I COMMUNITY FOUNDATION
Amplify the Power of Giving

Hawai'i Ocean Resources Management Plan July 2013



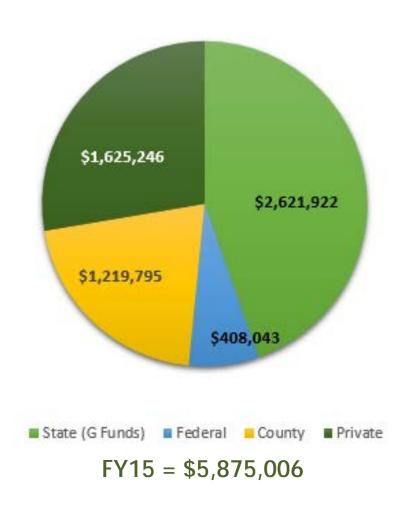




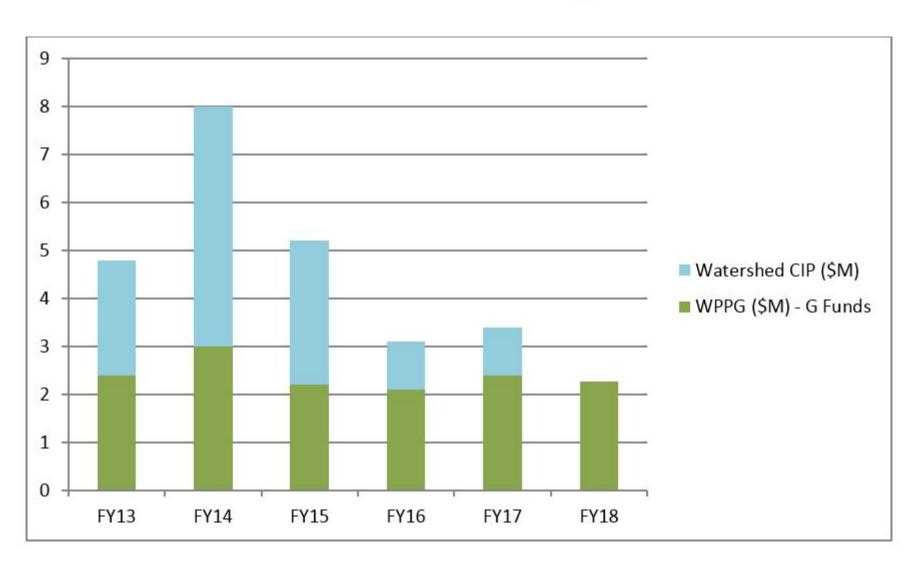


Where Does The WP Funding Come From?

Watershed Partnerships

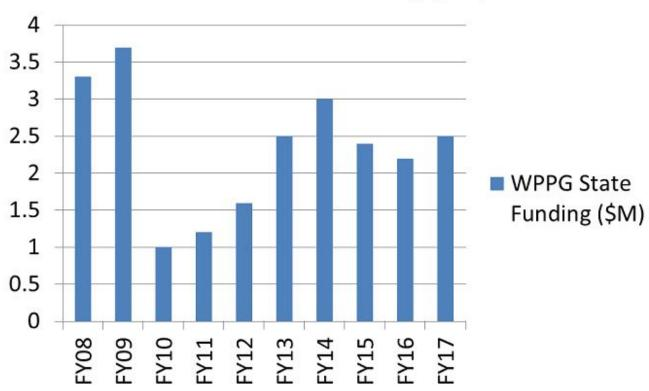


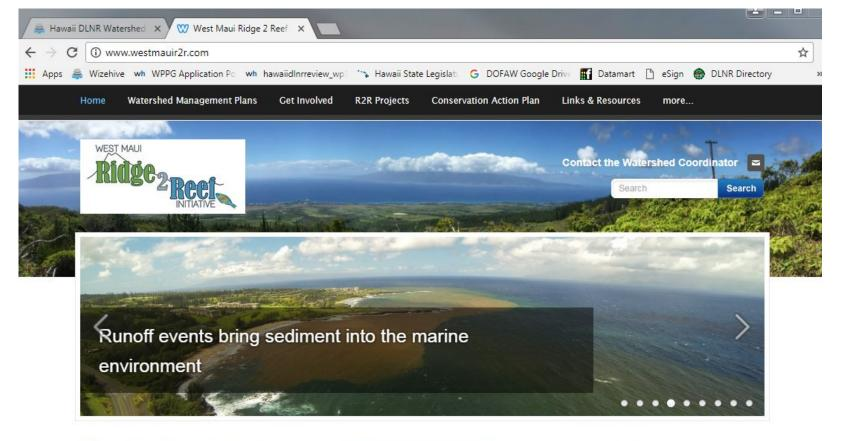
DOFAW's Watershed Partnerships Program and CIP Funding



DOFAW's Watershed Partnerships Program and State Funding



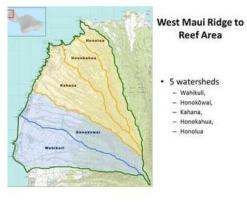




What is the West Maui Ridge to Reef Initiative?

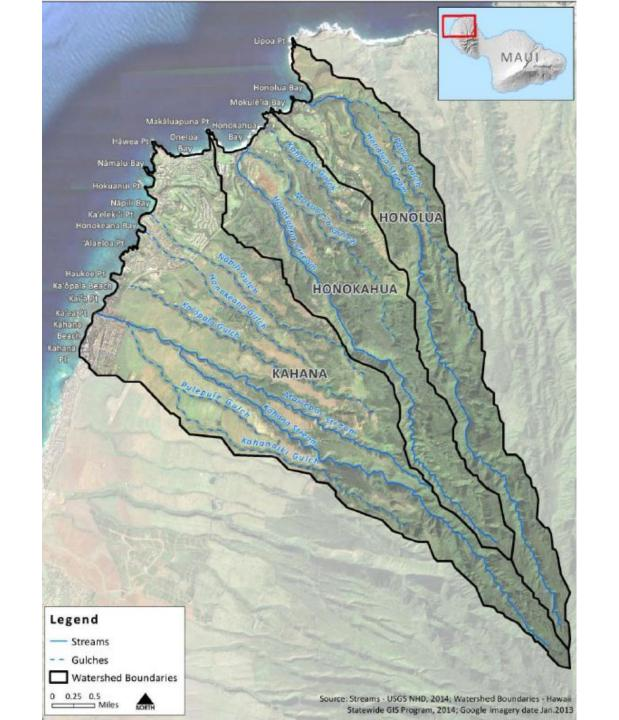
The West Maui Ridge to Reef (R2R) Initiative is an all-encompassing approach across multiple agencies and organizations to address adverse impacts to coral reefs in West Maui. The State recognized that an integrated and comprehensive approach to reduce land-based sources of pollution is one of the most important steps to help restore coral reef ecosystems. The R2R Initiative builds on already established efforts underway and leverages resources across a number of agencies and community groups to implement actions to reduce one of the key sources of reef decline – land-based sources of pollution.

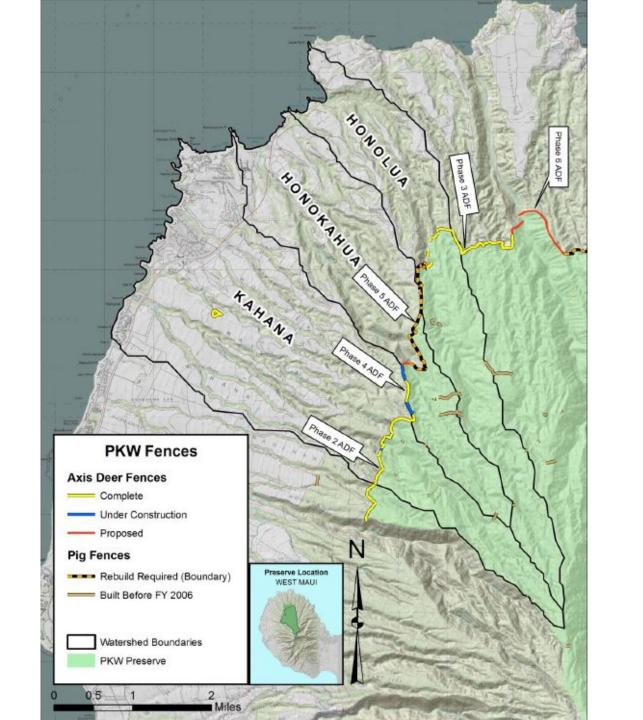
R2R Objective



Welcome!

Peruse through to learn about the R2R, better understand the health of your watershed from ridge to reef, and discover ways to get involved so that the West Maui you love will be thriving for your kids & their kids too! Check back often for updated information on projects and community opportunities. This site is managed by the West Maui Watershed & Coastal Management Coordinator who is contracted through the West Maui Soil and Water Conservation District working in support of the goals of the R2R.













Mahalo

Katie Ersbak DOFAW, Watershed Planner (808) 587-4189

Katie.C.Ersbak@Hawaii.gov